

Earth Observation on mountain areas using SNAP

<u>G. Cuozzo</u>, M.P. Alvarez, R. Barella, M. Darvishi, A. Jacob, C. Marin

10/09/2019

ESA UNCLASSIFIED - For Official Use





- Private research center (12 institutes)
- Based in Bolzano/Bozen (South Tyrol/ Italy)
- 300 people

Institute for Earth Observation

- Earth Observation for Environmental Monitoring
- Climate and Disaster Risk Main aim:
- ...to integrate remote sensing techniques with
- interdisciplinary approaches ...to monitor and understand key environmental dynamics
- and related risks ...by focusing on mountainous
- areas

ESA UNCLASSIFIED - For Official Use



Facilities

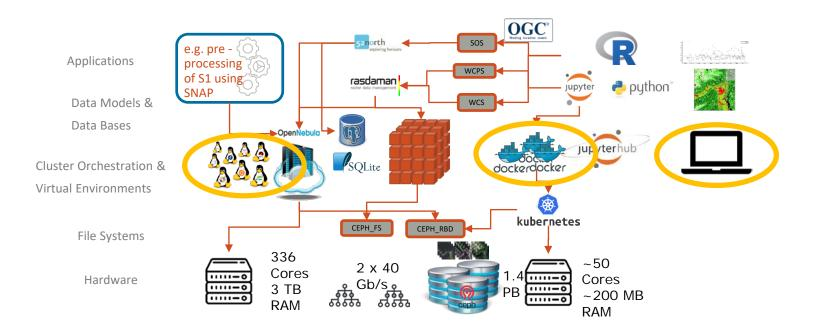
- Processing software and routines developed 'in house' related to soil, snow and vegetation monitoring (see <u>http://sao.eurac.edu</u> for more information)
- Hyperspectral and thermal instrumentation on board a UAV platform
- Moreover, Eurac is equipped with a Big Data processing and archiving infrastructure (1.4 PB archive data) and a computation cluster equipped with 340 nodes and 3 TB RAM with a direct access to the national scientific network (GARR)

Author | ESRIN | 18/10/2016 | Slide 2

The set of th

SAO Infrastructure





ESA UNCLASSIFIED - For Official Use

Author | ESRIN | 18/10/2016 | Slide 3

+

Typical SAR pre-processing workflow



- Define your graph in **SNAP** Desktop
- Define parameters of each node on the graph
- Execute in order to verify graph
- Save your graph nodes as XML files

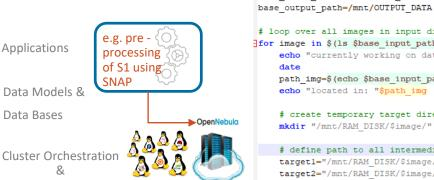
-ile	Graphs
	1
	Read
	<pre>]<graph id="Graph"></graph></pre>
	<version>1.0</version>
	<pre><node id="Speckle-Filter"></node></pre>
	<pre><operator>Speckle-Filter</operator></pre>
	<pre>sources></pre>
	<sourceproduct refid="\${source}"></sourceproduct>
	-
	<pre><pre>cparameters class="com.bc.ceres.binding.dom.XppDomElement"></pre></pre>
	<sourcebands>Sigma0_HH</sourcebands>
	<filter>Frost</filter>
	<filtersizex>5</filtersizex>
	<filtersizey>5</filtersizey>
-	<dampingfactor>2</dampingfactor>
>	<estimateenl>true</estimateenl>
	<enl>1.0</enl>
	<numlooksstr>1</numlooksstr>
	<windowsize>7x7</windowsize>
_	<targetwindowsizestr>3x3</targetwindowsizestr>
	<pre><sigmastr>0.9</sigmastr></pre>
R	ead Write <ansize>50</ansize>
1	<pre>Course Decision </pre>
	-
	-

ESA UNCLASSIFIED - For Official Use

AULIOI | ESKIN | 10/10/2016 | Slide 4

Typical operational workflow





336

Cores

3 TB

RAM

loop over all images in input directory for image in \$(ls \$base input path/);do echo "currently working on date: "Simage path img=\$(echo \$base input path/\$image/*/*.h5)

echo "located in: "\$path img

create temporary target directory mkdir "/mnt/RAM DISK/\$image/"

define input and output directories base input path=/mnt/INPUT DATA

define path to all intermediate results in RAM disk

target1="/mnt/RAM DISK/\$image/read.dim" target2="/mnt/RAM DISK/\$image/calibration.dim" target3="/mnt/RAM DISK/\$image/multilook.dim" target4="/mnt/RAM DISK/\$image/speckle.dim" target5="/mnt/RAM DISK/\$image/terrain.dim"

launch processing of all intermediate results sequentially per image

/opt/snap/bin/gpt /mnt/xml/read.xml -Psource="\$path img" -t "\$target1" /opt/snap/bin/gpt /mnt/xml/calibration.xml -Ssource="\$target1" -t "\$target2" /opt/snap/bin/gpt /mnt/xml/multilook.xml -Ssource="\$target2" -t "\$target3" /opt/snap/bin/gpt /mnt/xml/speckle.xml -Ssource="\$target3" -t "\$target4" /opt/snap/bin/gpt /mnt/xml/terrain.xml -Ssource="\$target4" -t "\$target5"

copy final result to persistent location

rsync -avhr /mnt/RAM DISK/\$image/terrain* \$base output path/\$image echo "finished processing off date: "\$image date

remove all intermediate results

rm -rf "/mnt/RAM DISK/\$image/"

ESRIN | 18/10/2016 | Slide 5

ESA UNCLASSIFIED - For Official Use

Applications

Data Models &

Virtual Environments

Data Bases

File Systems

Hardware



done

Pre-Processing of Sentinel-1 data



- The Eurac Research Sentinel-1 backscatter data pre-processing encompasses a number of standard SAR pre-processing steps in order to derive geo-coded intensity backscattering images.
- The pre-processing starts from ground range detected (GRD) data provided by ESA.
- These operations are performed using the tools included in SNAP (Sentinel Application Platform) version 6.0 but also some custom tools developed in Python by Eurac researchers:

ESA UNCLASSIFIED - For Official Use

Pre-Processing of Sentinel-1 data



- Application of the precise Sentinel orbit to the data (S);
- Removal of the thermal noise present in the images (S);
- Beta nought calibration (S);
- Assembly of the S1-tiles coming from the same track (S);
- Co-registration of the multi-temporal images (S);
- Application of the multi-temporal filtering (C) [1];
- Application of the gamma-MAP spatial filtering (S);
- Geocoding and sigma nought calibration (S);
- Masking of the layover and shadow (C).

(S indicates SNAP tool, C indicates custom tool)

[1] Quegan, T. L. Toan, J. J. Yu, F. Ribbes and N. Floury, "Multitemporal ERS SAR Analysis Applied to Forest Mapping", IEEE Transactions on Geoscience and Remote Sensing, vol. 38, no. 2, March 2000.

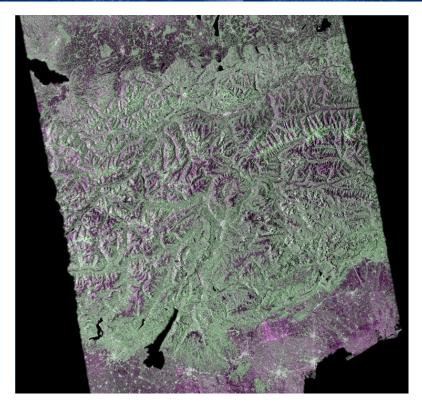
ESA UNCLASSIFIED - For Official Use

Author | ESRIN | 18/10/2016 | Slide 7

= II 🛌 == + II = 🔚 = E II II = = = = II 🖬 = II = II 🗮 🛏

Pre-Processing of Sentinel-1 data





ESA UNCLASSIFIED - For Official Use

RGB composition of preprocessed Sentinel-1 backscatter data (Red: VV; Green: VH Blue: VV) from Track 117 on 24 January 2016.


Credit: Contains modified Copernicus Sentinel data [2016]/Eurac Research

Author | ESRIN | 18/10/2016 | Slide 8

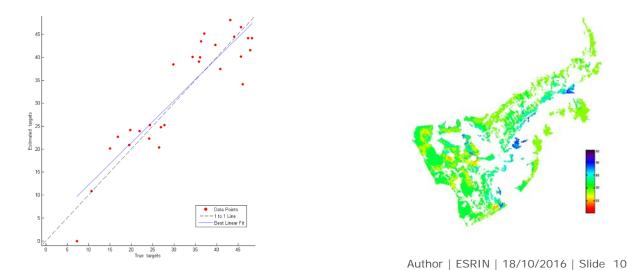
Example of application: Soil Moisture Content



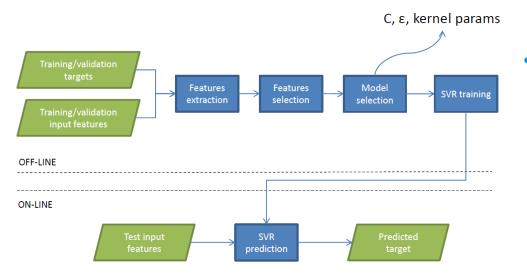
- Test Area in Val Senales monitored with fixed stations and field campaigns
- Sensitivity Analysis: SAR backscattering vs Soil Moisture Content (SMC)
- Support Vector Regression methods (SVR) using different features and data (Backscattering, NDVI, LAI, LIA, landcover maps) to derive SMC maps



ESA UNCLASSIFIED - For Official Use



SVR architecture



• Notes about SNAP:

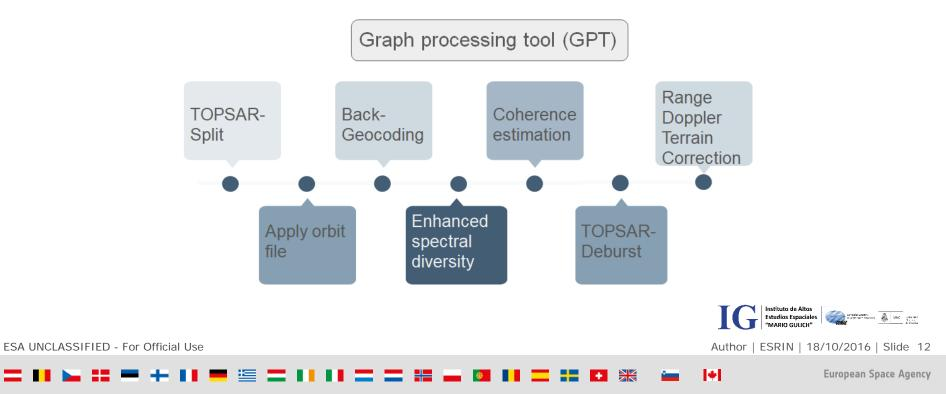
- Local Incidence Angle
- Different SAR filtering methods available
- Layover/Shadow masks not directly implemented

ESA UNCLASSIFIED - For Official Use

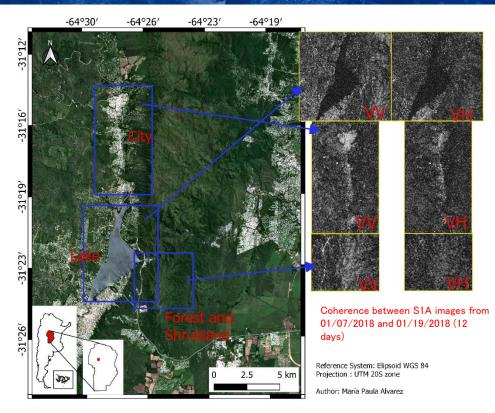
Author | ESRIN | 18/10/2016 | Slide 11



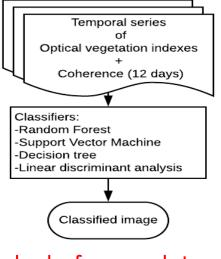
• Use of Sentinel-1 coherence maps



Example of application: Forest cover type classification CSA



Forest cover type classification



levels of accuracy between 65–95%

ESA UNCLASSIFIED - For Official Use

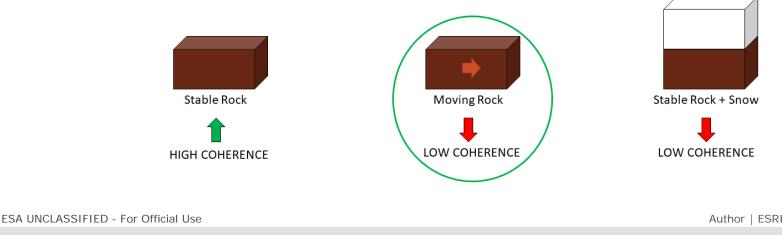
Author | ESRIN | 18/10/2016 | Slide 13



In our research line focused on glacier we developed methods for automatic glacier outlines extraction.

The bare ice part of glacier is mapped using optical data instead the debris covered part is identified exploiting Sentinel-1 data.

In this workflow we use SNAP for coherence computation.



Author | ESRIN | 18/10/2016 | Slide 15

Integration of SNAP and Python for automatic processing

- esa
- Since our method is fully automatic, SNAP is used via GPT in a python framework



- Scene downloading
- GCP reading for subswath identification
- Processing parameters definition
- Call SNAP from command line

ESA UNCLASSIFIED - For Official Use




 Coherence computation using GPT

Author | ESRIN | 18/10/2016 | Slide 17

Multi-temporal filtering of coherence and data integration



- The coherence is filtered selecting the maximum value for each pixel position in order to exclude seasonal snow and displacements not related to the presence of debris covered glaciers
- Once the coherence is filtered the information coming from different tracks is merged with an averaging operation



ESA UNCLASSIFIED - For Official Use

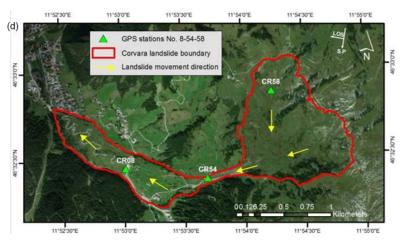
• This final coherence is used for **debris covered glacier outlines extraction**

Author | ESRIN | 18/10/2016 | Slide 18

Example of application: landslide deformation monitoring



- Differential SAR interferometry is well recognized tool for monitoring slow slope deformations
- The use of a stack of images could be used to derive the time series deformation by means of algorithms like Persistent Scatterers or Small Baseline Subset
- Multi-temporal interferometry has been applied to the landslide of Corvara

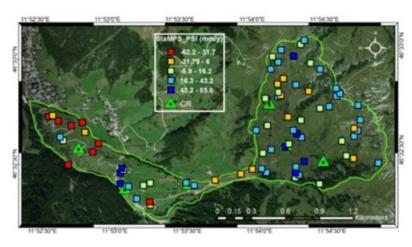


ESA UNCLASSIFIED - For Official Use

Author | ESRIN | 18/10/2016 | Slide 19

Example of application: landslide deformation monitoring

- Corner reflectors installed
- 3 permanent GPS stations
- Periodic GPS field campaigns
- SAR data selected and processed since SLC level
- Unwrapping using SNAPHU (only Linux)



ESA UNCLASSIFIED - For Official Use

- Multi-temporal interferometry performed using StaMPS software
- Good software interfacing with PS but not with SBAS



Author | ESRIN | 18/10/2016 | Slide 20

Final considerations



- SNAP is a very flexible and friendly tool for EO data processing
- It could be used in synergy with Python or other scripting languages
- To obtain good performance GPT is often needed to speed up the processing and overcome JVM RAM management issues
- Automatic identification of the sub-swath that contains the area of interest would be an interesting feature to add in SNAP
- It would be interesting if the whole (multi)-interferometric chain were implemented in SNAP (Windows and Linux)
- A good forum is available and very clear and useful tutorials (it would be good to have more on the use of GPT)
- Especially for mountain areas, it could be good to have a tool for estimation of layover/shadowing masks
- Estimation of visibility masks starting from information of data provider without an image already available for data selection tasks

ESA UNCLASSIFIED - For Official Use

· = ■ ► = = + ■ = = = = ■ ■ ■ ■ ■ ■ ■ ■ ■ ■ ■



Thank you very much for your attention!

Giovanni Cuozzo – giovanni.cuozzo@eurac.edu

Contributors: Maria Paula Alvarez, Riccardo Barella, Mehdi Darvishi, Alexander Jacob, Carlo Marin

ESA UNCLASSIFIED - For Official Use

Author | ESRIN | 18/10/2016 | Slide 22